

## June 28, 1977

## Fala-77 Military Exercise Maritime Front Reconnaissance Plan for an Amphibious Assault Operation

#### Citation:

"Fala-77 Military Exercise Maritime Front Reconnaissance Plan for an Amphibious Assault Operation", June 28, 1977, Wilson Center Digital Archive, Institute of National Remembrance (IPN-BU). Translated for CWIHP by Gary Goldberg. https://wilson-center-digital-archive.dvincitest.com/document/114602

## **Summary:**

This document summarizes the objectives of a 1977 Warsaw Pact reconnaissance military exercise intended to gather information about enemy defensive capabilities on the islands off the coast of Denmark and Norway, particularly Zealand.

### **Credits:**

This document was made possible with support from Leon Levy Foundation

# **Original Language:**

Russian

## **Contents:**

Translation - English

[Polish declassification stamps]

Approved Secret
Commanding General of Copy Nº 3
the Maritime Front Exercise
/signature/
28.06.77

MARITIME FRONT RECONNAISSANCE PLAN FOR AN AMPHIBIOUS ASSAULT OPERATION for the period D-4 through D-7

Map 1:500,000 published in 1964

PURPOSE OF THE RECONNAISSANCE: To establish the degree of combat readiness of enemy men and equipment to defend the Danish islands and the southern coast of Norway, especially Zealand; to learn the deployment and combat use of troops; and to reconnoiter the degree of engineering preparation for a defense against assault landings.

The main reconnaissance efforts are to be concentrated on Zealand.
one-up #
primary tasks of reconnaissance
primary targets, areas (sectors) of reconnaissance
the timeframes the tasks are performed
estimate of the men and equipment of front reconnaissance
naval reconnaissance means
army reconnaissance means
information from GS [hydrographic service?] and neighbors □□□ □□□□
special purpose reconnaissance groups
signal intelligence
communications intelligence post of the 30th ortp []
direction-finding posts
total 🔲 🗎
29th oradp [Independent Communications Intelligence Regiment]
30th ortp
1
2
3
4
5

1.

#### BEFORE THE START OF THE OPERATION

2 (D2)

Learn enemy measures to prepare and use nuclear and chemical means of attack.

Learn enemy measures for the operational deployment of the ground forces of the Jutland brigades, their groupings, and also the intentions for their use. Learn possible measures to reinforce the SV [ground forces] by sending formations from Great Britain and the US. Find the time and grouping of the forces advancing to occupy the forts in RAKSE [SIC, probably FAKSE] and KØge Bays and cities, especially COPENHAGEN.

The NG [Nike Hercules] ZURS [SAM] battalion and the HAWK S [Improved?] of the 650th Battalion [KONGELUDS] STEVNS FORT MOSEDE FORT DRAGØR FORT
1st and 2nd Zealand Brigades; 2nd bmp; NATO mobile forces
from 27 June to D
from 27 June to D
3x (D2)

12

\_

-

4

12

6-8

4-6

Signals intelligence, six posts

Signals intelligence, four posts; intelligence ships - one ship

10th Air Army
11th Army

General Staff [G]RU,
GRU TVD

General Staff [G]R,

GRU TVD 🔲

□□□□ 3.

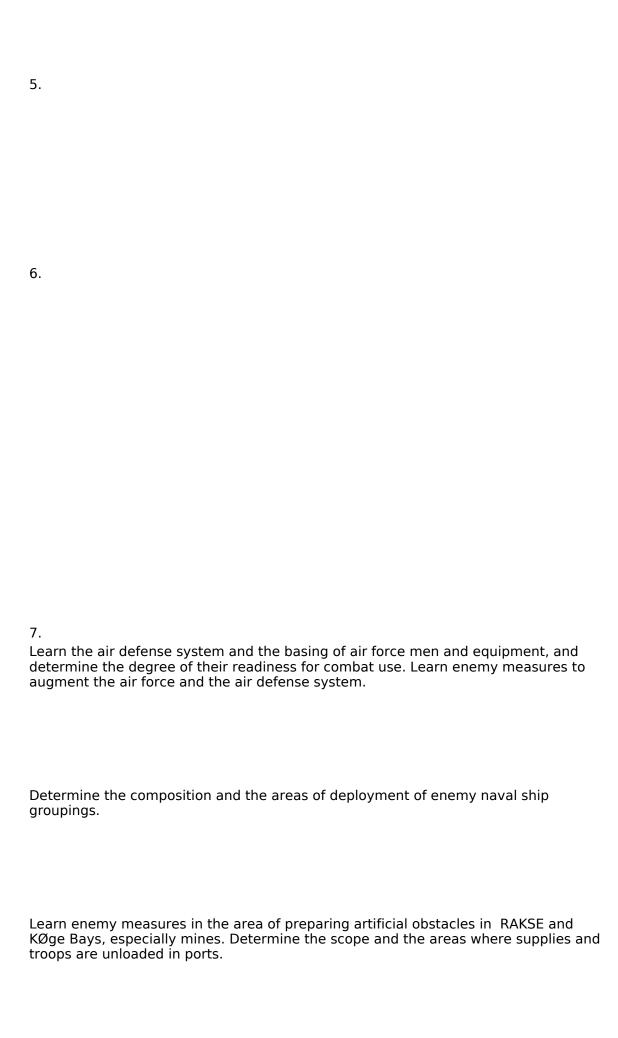
5.

2.

3.

2.

3.



Determine the grouping and nature of the operations of electronic warfare subunits total by the start of the operation including for reconnaissance of means of mass destruction **RESERVE** DURING THE AMPHIBIOUS ASSAULT OPERATION A. During the period of crossing by sea and the seizure of bridgeheads Confirm the grouping of means of mass destruction and learn enemy measures to use them Establish the time, sectors, and quantities of air forces men and equipment able to operate against the assault forces Determine the time, sectors, and order of battle of the naval ship strike groups operating against the assault forces Determine the grouping of ground forces in the assault landing areas. Identify the sectors in which enemy reserves are being brought up. Learn the enemy's ability to reinforce ground forces by transferring troops from Great Britain and the US. Learn the possibility of air force and naval reinforcement from groupings operating in the North Sea Track the grouping of Norwegian ground forces and the preparations of the defense lines of the southern coast. Identify possible measures to reinforce the grouping of troops in the sector TØNSBERG- FARSUND (Norway) and in the area of COPENHAGEN (Denmark) TOTAL during the period of crossing by sea and the seizure of bridgeheads

**RESERVE** 

including for reconnaissance of means of mass destruction

B) During the accomplishment of amphibious assault operation missions

Track the grouping of means of nuclear attack. Identify enemy measures to use them in a timely manner

Confirm the ground forces grouping. Find the composition and condition of the reserves and the intentions to use them. Devote special attention to discovering enemy intentions to reinforce the ground forces by transferring troops from Great Britain and the US

Constantly track air operations. Determine air defense aircraft and equipment losses. Identify measures to reinforce the air defense grouping and system

Track the operations of enemy navy ship groupings. Identify possible reinforcements and enemy intentions for the further use of naval forces

Identify enemy measures to prepare and carry out a troop maneuver. Discover enemy intentions to use new forces.

Verify the condition and changes in the equipment of lines of defense, especially minefields. Identify additional engineering preparation measures. [Pay] special attention to measures to lay new nuclear minefields

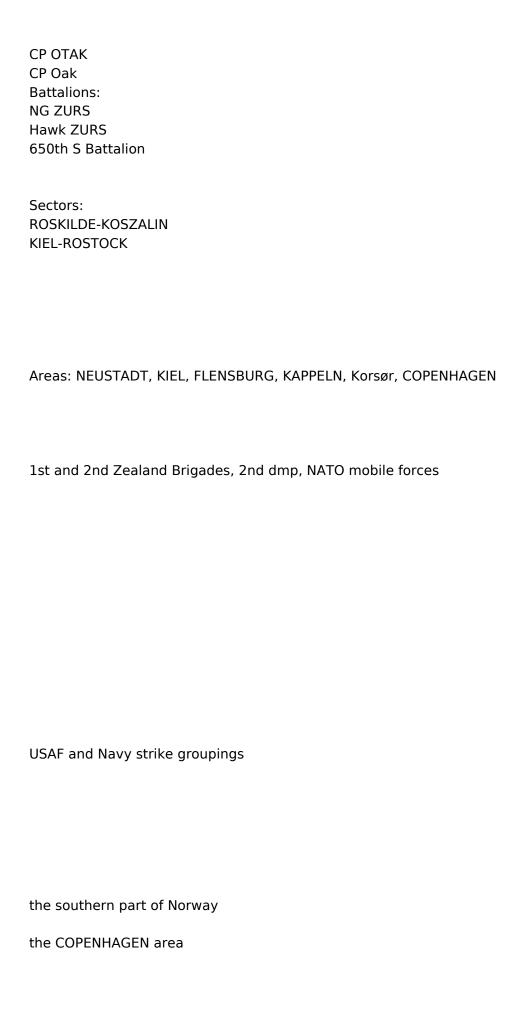
Track the changes of the grouping of Norwegian troops. Identify possible measures to reinforce troops, especially in the sector TØNSBERG- FARSUND

TOTAL during the period of the accomplishment of the amphibious assault operation missions

including for reconnaissance of means of mass destruction

RESERVE ZURS NG ZURS HAWK

the western part of the BALTIC and the ZONES approaching the Straits
the northern part of the FRG the Jutland Peninsula the Danish islands
Obrer [expansion unknown] Oak; 120th brr [probably Communications Intelligence Brigade]
38



CP OTAK CP Oak

Battalions: NG ZURS and HAWK 650th S Bn

1st and 2nd Zealand Brigades 2nd dmp NATO mobile forces

#### ROSKILDE-KOSZALIN KIEL-ROSTOCK

areas: NEUSTADT-KIEL FLENSBURG-Korsør, KAPPELN, COPENHAGEN

2nd dmp NATO mobile forces

Jutland Peninsula, Danish islands

from 27 June to D

from 27 June to D

from 27 June to D

from D to D2

from D3 to D7

## from D3 to D7

3x

(D2)

2 (D2)

1

(D3)

2 (D2) 8/11

8/12

4

-

\_

8

-

-

4

2 8-10

8-10

10-12

3

39-40

6-8

6-8

10-12

9

10

49-53

6-8

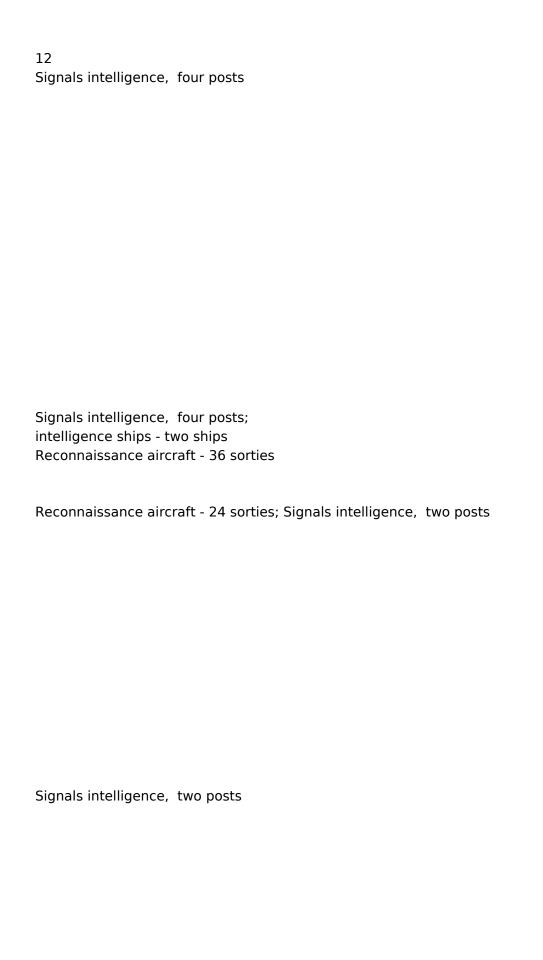
10

6-8

10

66-68

6-8

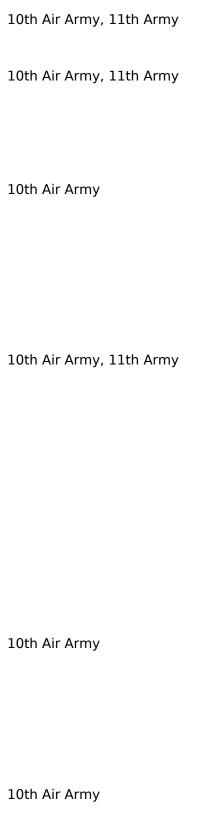


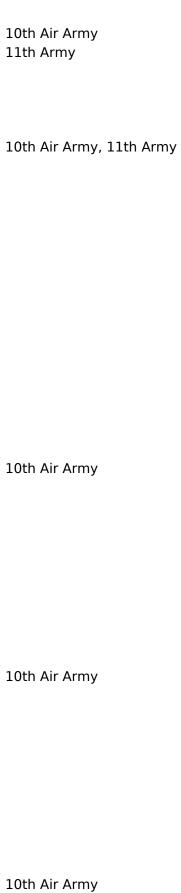
Signals intelligence, six posts
Signals intelligence, eight posts
Intelligence ships - two ships; 26 reconnaissance sorties; signals intelligence, six posts
Intelligence ships - three ships; 24 reconnaissance sorties; signals intelligence, four posts
signals intelligence, four posts



10th Air Army 11th Army 10th Air Army 11th Army, 10th Air Army

signals intelligence, two posts





10th Air Army

10th Air Army General Staff [G]RU GRU TVD

General Staff [G]RU GRU TVD

General Staff [G]RU GRU TVD GRU TVD

RU GSh GRU TVD

RU GSh GRU TVD RU GSh GRU TVD

RU GSh GRU TVD

RU GSh GRU TVD

RU GSh GRU TVD RU GSh GRU TVD

RU GSh GRU TVD

RU GSh GRU TVD

RU GSh GRU TVD

RU G	Sh
GRU	TVD

RU GSh GRU TVD

RU GSh
GRU TVD [][]
TOTAL FOR THE OPERATION
139

8/12
50
16

14 13

66

13 regimental sorties

## MAIN ORGANIZATIONAL MEASURES

- 1. Issue preliminary instructions to OSNAZ [special communications intelligence detachment] units by 2200 27 June. Issue operational intelligence instructions to armies and front units two days before the start of the operation.
- 2. Begin reconnaissance on behalf of the impending operation starting 27 June

without violating the border.

- 3. Relocate OSNAZ units and occupy the lines to conduct reconnaissance on behalf of the operation 24 hours before the start of the operation.
- 4. By 2400 28 June work out the issues with the naval staff to coordinate intelligence personnel and equipment and the information exchange before the start of and during the course of the operation in accordance with the missions indicated in column 11.

The Polish Navy has for this purpose:

- five II-28R [entered by hand: 10 LIM-1A 12 MIG-21R] aircraft
- three ship electronic reconnaissance posts including the following number of direction-finding posts
- 22 HF DF posts
- six UHF DF posts
- six radiotechnical reconnaissance posts
- the 6th Radio Reconnaissance Center comprising 48 HF DF posts is deployed at the line BRANIEWO-USTKA-DZIWNÓW. Lt. Col. Torba is responsible for coordination.
- 5. [The following] have been developed for the intelligence plan by the chiefs of special sections in the form of separate documents:
- 1. A plan for the combat use of special front reconnaissance men and equipment
- 2. A plan for the combat use of front radio and radiotechnical reconnaissance units.

CHIEF OF INTELLIGENCE OF CHIEF OF STAFF OF THE THE FRONT MARITIME FRONT /signature/ /signature/

Six copies made

Copy Nº 1 - the exercise control staff

- 2 the command of the assault troops
- 3 the 3rd CP [SIC]
- 4 the Commanding General of the Maritime Front
- 5 the Chief of Staff of the Maritime Front
- 6 to file

Drafted by Colonel Morawski Typed CP/27.06.1977 Copy machine Nº 016